

Grand Limited Area Model Ensemble Prediction System

The GLAMEPS project for ensemble predictions for Europe: Current status and future plans

> Joris Van den Bergh On behalf of the GLAMEPS team

Forecaster's Meeting, Lisbon, October 2015



- What is GLAMEPS?
- Current version (v.2)
- Future plans (v.3)
- Some recent verification results.
- GLAMEPS at RMI Belgium.

What is GLAMEPS?

- A collaboration of the HIRLAM and ALADIN consortia.
- A multi-model limited area prediction system (LAM-EPS) over Europe.
- Different versions of ALARO and HIRLAM with lateral boundary conditions from ECMWF ensemble members (ENS).

What is GLAMEPS?

Downscaling of ECMWF ENS

- 52 ensemble members:
 - 26 Alaro (two different surface schemes),
 - 26 Hirlam (two different cloud physics).
- Runs at ECMWF as a time critical facility.
- Makes use of lagged members to have four forecasts per day.

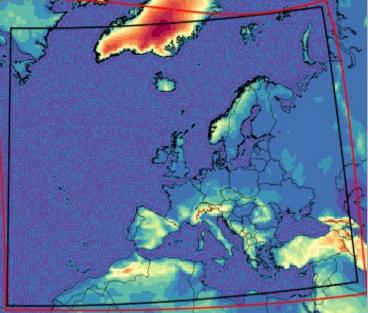
GLAMEPS v2

operational since October 2013

Runs as time-critical facility at ECMWF 48 + 4 ensemble members Nested in ENS Forecast range 54h, 4 times/day ~8km resolution

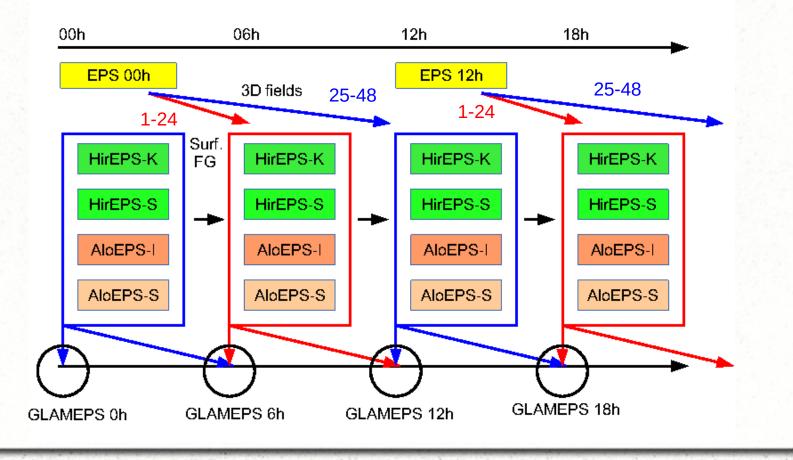
4 sub-ensembles:

- 2 HIRLAM ensembles with 3DVar for the control and stochastic physics + perturbed surface obs. in all members.
- 2 ALARO ensembles in downscaling mode.
- Half of the members are lagged.



GLAMEPS v2

At every forecast time, 28 new members are combined with the 24 perturbed members from 6 hours earlier.

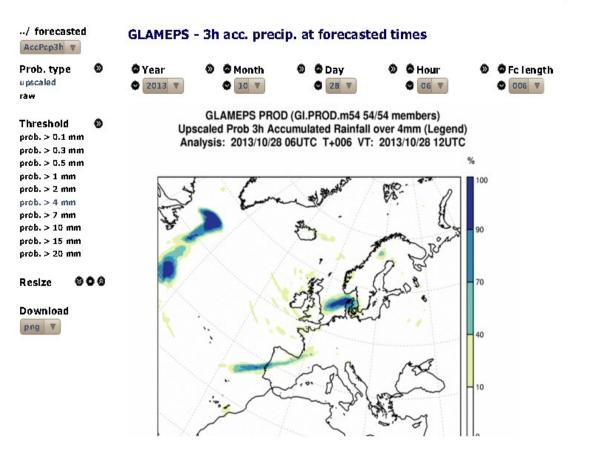




- Website: <u>https://glameps.hirlam.org</u>

GLAMEPS - 3h acc. precip. at forecasted times Fig: All Favorites

https://glameps.org/forecasted/index.html?choice_ind=0



10/28/2013 04:25 PM

1 of 1

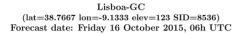
GLAMEPS-o-GRAM

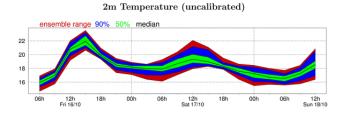
Available for a long list of locations.

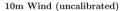
Updated every 6 hours.


Available as .png from the GIAMEPS web site.


GLAMEPS-o-GRAM



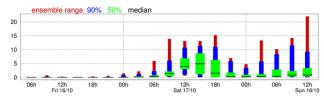














- Main contributor to ensemble spread is multimodel setup.
- Lagged members improve spread, but for many variables the effect is mainly at the beginning of the run.
- Spread of ALARO members is currently less than the HIRLAM members (downscaling with no extra perturbations added).



- Increase resolution to ~5km (domain size may have to be reduced a bit).
- Inflate initial perturbations to increase spread.
- Include CAPE Singular Vectors.
- ALARO: implement perturbations in horizontal diffusion.
- Improve the calibration method.
- Foreseen for spring 2016.



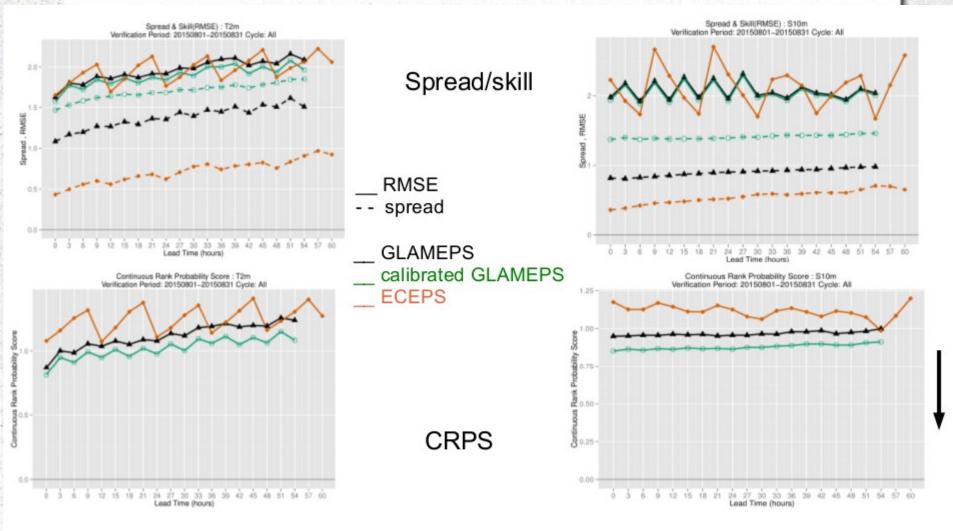
Extended Logistic Regression

$$\mathsf{P}(y < q_j | x) = \Lambda\left(rac{g(q_j) - eta x / lpha}{1 / lpha}
ight),$$

$$\Lambda(x) = \frac{e^x}{1+e^x}$$

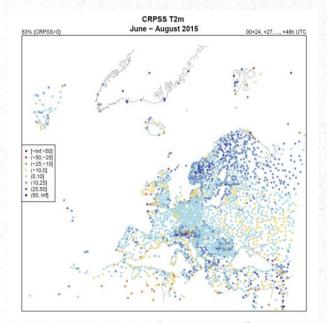
- Predictors: (square root of) ensemble mean and grid point elevation.
- Currently only T2m and S10m, trained over the whole domain (but separate per forecast time).
- A calibrated ensemble is sampled (pointwise) from the resulting probability distribution function for the fixed quantiles 1...N/(N+1).
- In the future, it is planned to add other spatial dependencies.

Calibration Results

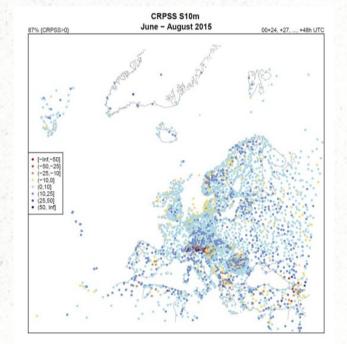


John Bjørnar Bremnes, Thomas Nipen, Maurice Schmeits, Juha Kilpinen, Karoliina Hamalainen

Calibration Results



1.8 . . .



CAPE singular vectors

Flooding Copenhagen, August 14, 2010

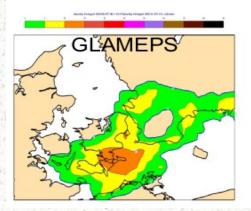
18 – 21 UTC

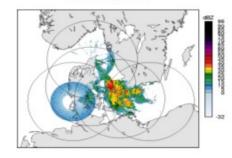


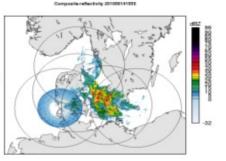
Probability exceeding 10mm between 18-21 UTC

н

Defaulf







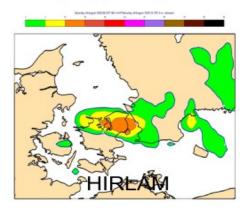




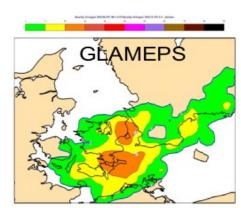
(06+15) - (06+12)

н

G







GLAMEPS at RMI Belgium

Overview models



GLAMEPS precipitation forecast for Belgian stations

precip > 1 mm

GLAMEPS forecast of 23/02 06:00 UTC:

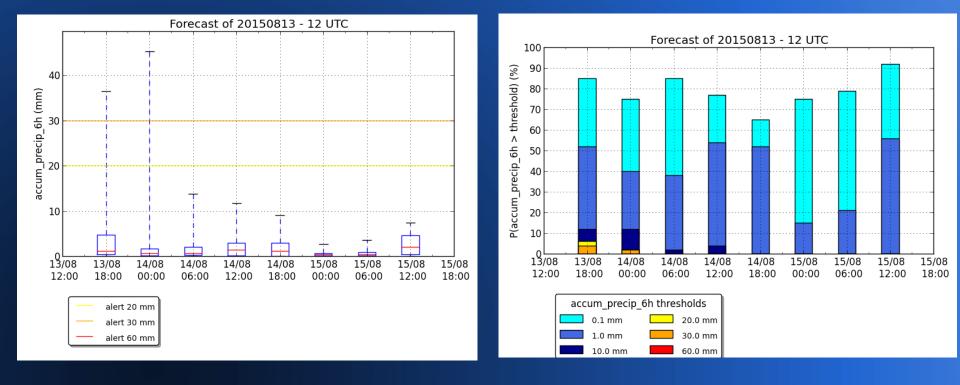
Estimated probability of exceeding threshold of 1 mm (green color: estimated probability < 10 %).

Stations / Forecast	23/02 12:00	23/02 18:00	24/02 00:00	24/02 06:00	24/02 12:00	24/02 18:00	25/02 00:00	25/02 06:00
Oostende-Airport					10 %			
Chievres	37 %	85 %			37 %	48 %		
Uccle	40 %	83 %			33 %	58 %		
Antwerpen-Deurne	23 %	69 %			23 %	29 %		
Florennes	88 %	92 %		10 %	67 %	79 %		
StHubert	> 95 %	67 %	23 %	17 %	69 %	87 %	52 %	12 %
Bierset	88 %	67 %		10 %		67 %		
Kleine-Brogel	54 %	65 %		10 %	10 %	63 %		
Elsenborn	> 95 %	60 %	31 %	10 %	60 %	79 %	67 %	50 %
Gent-Industrie	13 %	69 %			27 %	17 %		

Click station names for detailed forecasts.

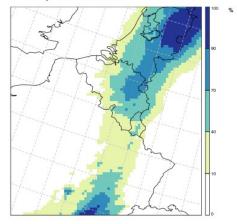
precip > 10 mm » precip > 20 mm » precip > 30 mm » precip > 60 mm »

Precipitation Forecasts

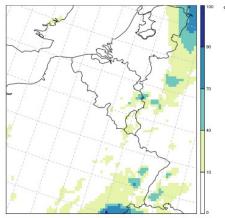


GLAMEPS probability of precipitation

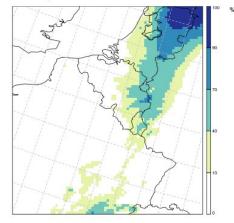
GLAMEPS Prob PCP3h over 1mm (Legend) Analysis: 2015/03/25 00UTC T+009 VT: 2015/03/25 09UTC



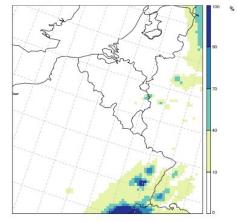
GLAMEPS Prob PCP3h over 1mm (Legend) Analysis: 2015/03/25 00UTC T+018 VT: 2015/03/25 18UTC



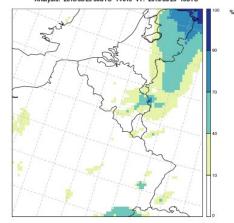
GLAMEPS Prob PCP3h over 1mm (Legend) Analysis: 2015/03/25 00UTC T+012 VT: 2015/03/25 12UTC



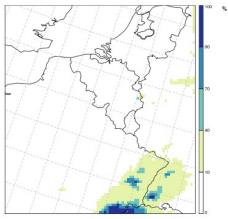
GLAMEPS Prob PCP3h over 1mm (Legend) Analysis: 2015/03/25 00UTC T+021 VT: 2015/03/25 21UTC



GLAMEPS Prob PCP3h over 1mm (Legend) Analysis: 2015/03/25 00UTC T+015 VT: 2015/03/25 15UTC



GLAMEPS Prob PCP3h over 1mm (Legend) Analysis: 2015/03/25 00UTC T+024 VT: 2015/03/26 00UTC



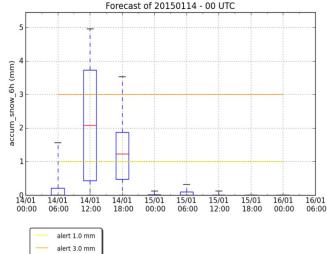
GLAMEPS snow forecast

ELSENBORN

Forecast of 6 hour accumulated snow

Box and whisker plot

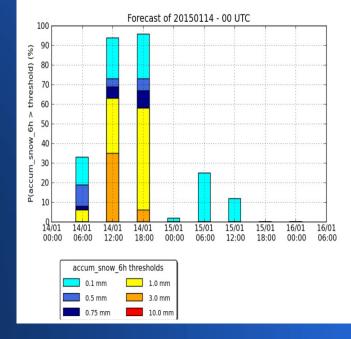
The box extends from the lower to upper quartile values of the forecast (P25% to P75%), with a red line at the median. The whiskers extend from the box to show the outliers (ensemble minimum and maximum).



alert 10.0 mm

Probability plot

Probability of exceeding thresholds.



Some GLAMEPS Users

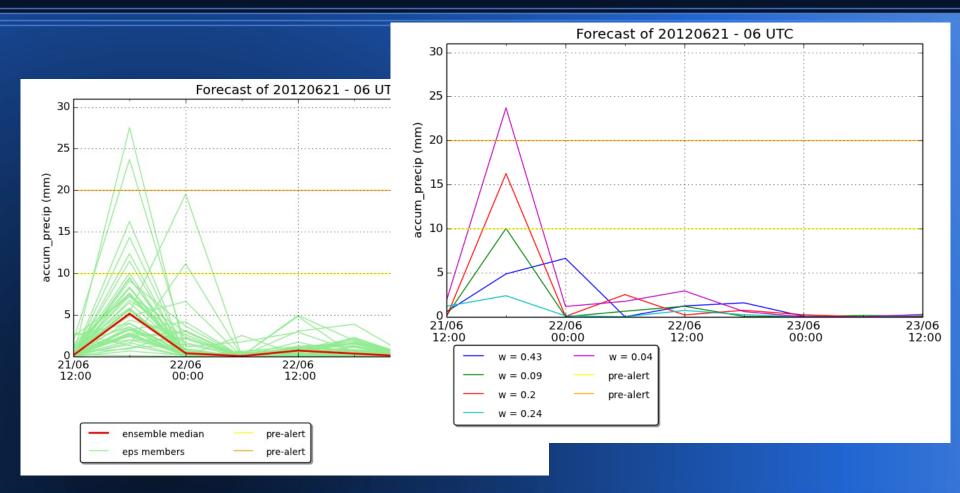
Weather Office at RMI

 Vlaamse Milieumaatschappij (VMM) uses GLAMEPS for probabilistic hydrological forecasts for the first 2 days of their forecasts for river basins in Flanders.

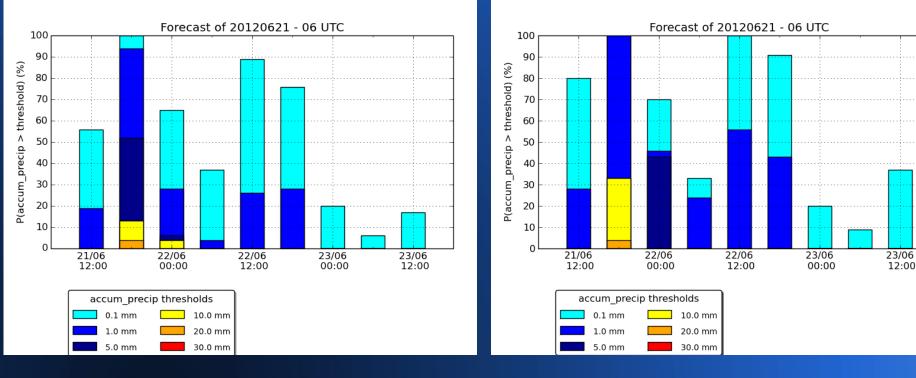
www.overstromingsvoorspeller.be

- Other hydrological services also interested.
- Future users? : wind energy sector, ...

Validation of clustering for VMM



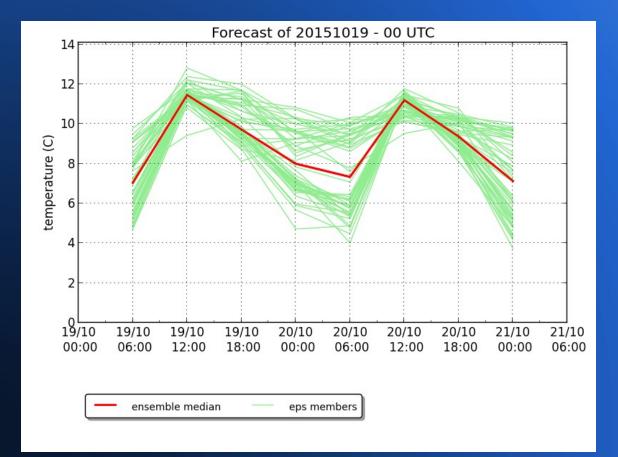
Hierarchical clustering



Temperature forecasts, summer

AMEPS forecast of 13/08 00:0 imated probability of exceedin tations / Forecast 13		20.0.C (green colo															
tations / Forecast 13			r: estimated probal	oility < 10 %).													
	3/08 06:00	13/08 12:00	13/08 18:00	14/08 00:00	14/08 06:00	14/08 12:00	14/08 18:00	15/08 00:00									
ostende-Airport										F	orecast	of 201	50813 -	00 UTC			
ent-Industrie								35			<u></u>						
hievres		27 %		ļ		ļ	ļ										
ccle ntwerpen-Deurne		12 %		<u> </u>		<u> </u>		30									
lorennes		37 %					-	25									
tHubert		25 %		ļ			ļ	0 		·			-				
ierset		42 %															
leine-Brogel								C) 0 15									
lsenborn								<u>بع</u> 10									
ck station names for detailed fo	forecasta																
								5									
temperature > 35.0 C »								0	12/00	12/22	12/22	1.1/00	1400	14/00	14/00	15/00	
								13/08	13/08 06:00	13/08 12:00		14/08 00:00	14/08 06:00	14/08 12:00	14/08 18:00	15/08 00:00	15/08 06:00

Temperature forecasts, winter



Thank your for your attention. Questions?