

UERRA - Uncertainties in Ensembles of Regional ReAnalyses

Per Undén: Coordinator UERRA (SMHI), Andrea Kaiser-Weiss (DWD), Manola Brunet (URV), Richard Renshaw

(Met Office), Gé Verver, Else van den Besselaar, Albert Klein Tank (KMNI), Phil Jones (UEA) and UERRA partners

SEVENTH FRAMEWORK PROGRAMME

Preparing for the Operational Copernicus Climate Change Service

- Produce European regional meteorological reanalyses of Essential Climate Variables for several decades with data services and uncertainty estimation;
- At higher resolution than before and multimodel and ensemble data assimilation
- Provide observations for reanalyses
- User interaction and user driven archives and visualisation services

Building and running pre-operational pan-European multi-model ensemble reanalysis systems Operational archiving and data services of Upper air model, pressure and height level parameters Surface parameters and diagnostic parameters

REGIONAL REANALYSES Met Office HErZ-DWD SMHI/MF MF/SMHI SMHI METEO FRANCE **Ensemble Nudging HARMONIE MESCAN** MESAN Hybrid 4D-Var. **Domains & orography** (LETKF) 3D-VAR **Ensemble of 4D-VARs** 2D advanced statistical 2D advanced statistical interpolation interpolation 1 Control 12 km 1 Control 12 km SMHI 1 member 11 km 70 levels 40 levels **Downscaled ALADIN Downscaled 3D HIRLAM** 65 levels 20 members 24 km 20 members 12 km model background climatological 2 members physics ensemble ensemble MET OFFICE COSMO UNI BON adaptation background deterministic ~1961-2013 Surface and climate deterministic 2006-2010 AVHRR, METEOSAT ensemble ~1978 -2013 5 years ensemble stations T, Td, precipitation ensemble 5 years SEVIRI and **MVIRI** Conventional obs, 5 km resolved T2m, Td, Conventional obs, Large scale constraint Conventional obs 5 km Cloud fraction satellite data, precip. precipitation from ERA 1961 - ~2013 ~1982 - 2013 boundary forcing from global ERA reanalyses

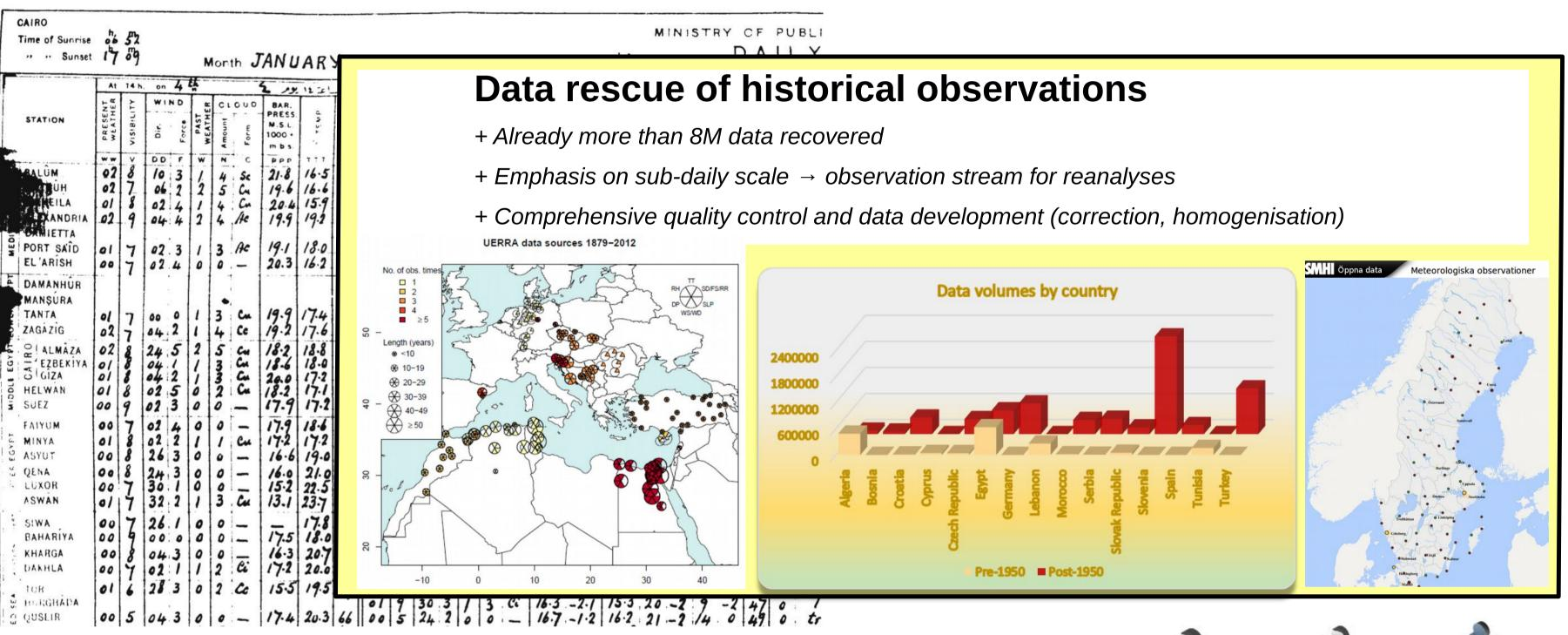
(ERA-40, -Interim, coming —SAT or -5, incl. Ensembles)

DATA ASSIMILATION



OBSERVATIONS GLOBAL ANALYSIS REGIONAL REANALYSIS

- + Regional reanalyses driven by global forcing and upper-air and surface observations using frozen systems
- + Multi-model and -technique ensembles of reanalyses
- + Surface and upper-air parameters



ARCHIVING IN MARS

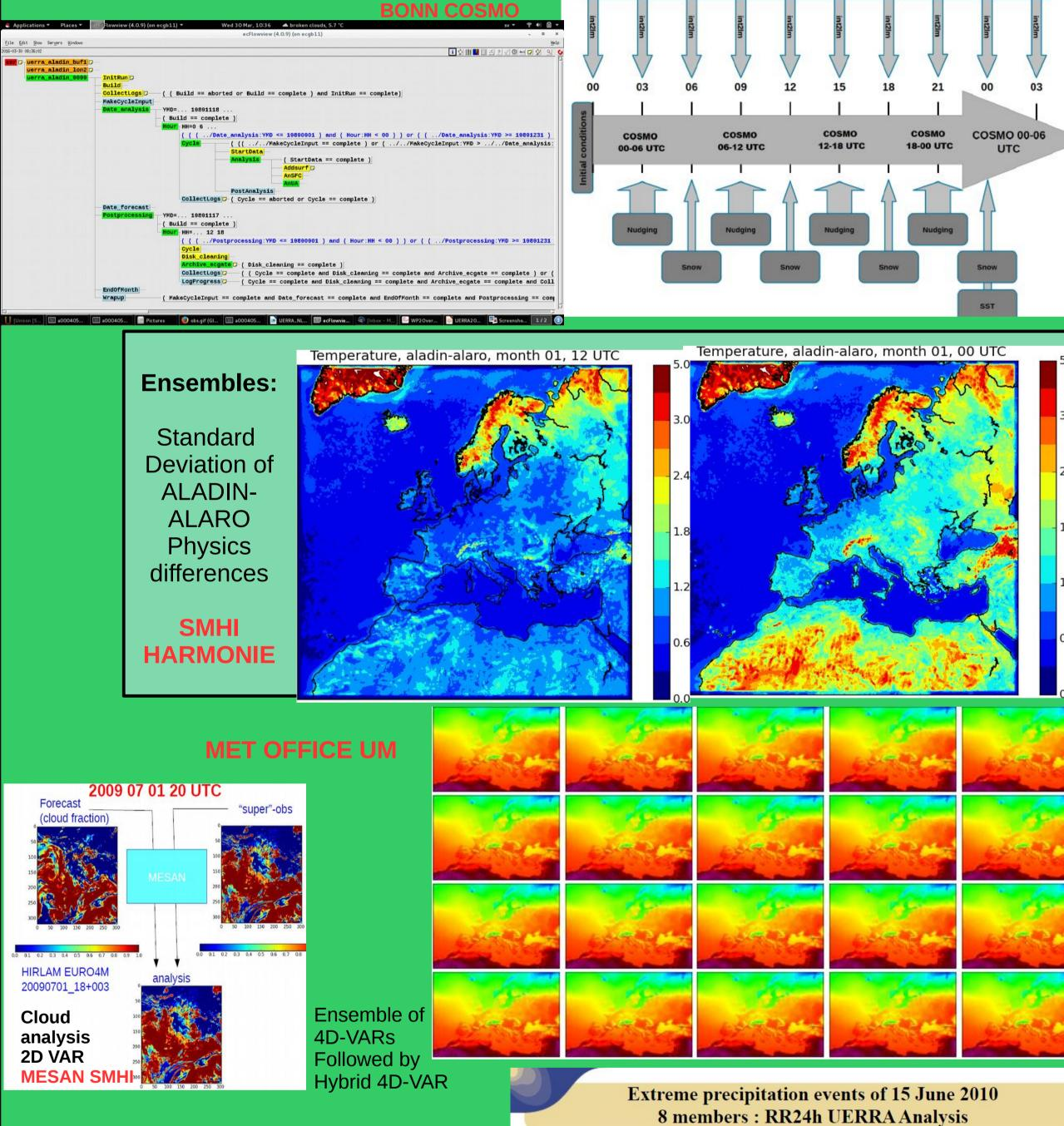
+ The common UERRA archive is MARS at ECMWF

+ Data services from MARS and ESGF interface

+ Visualisation through Metview and WMS

+ Web Map Servers

ERA-INTERIM reanalysis boundaries 3-dim regional reanalysis 2-dim downscaling & reanalysis



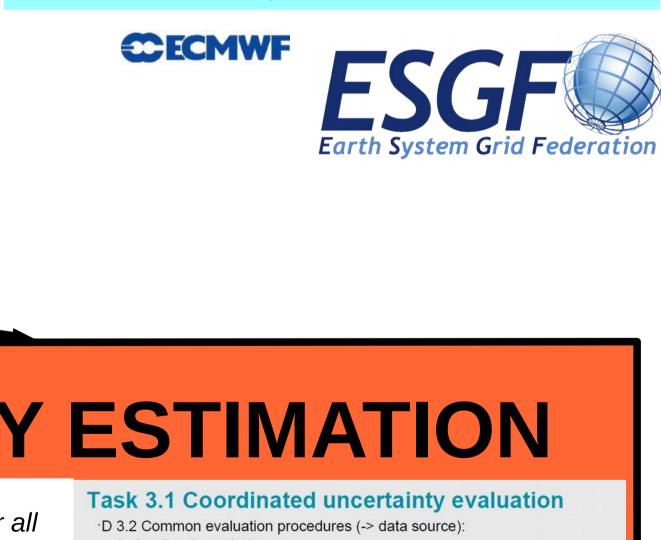
UERRA-an1

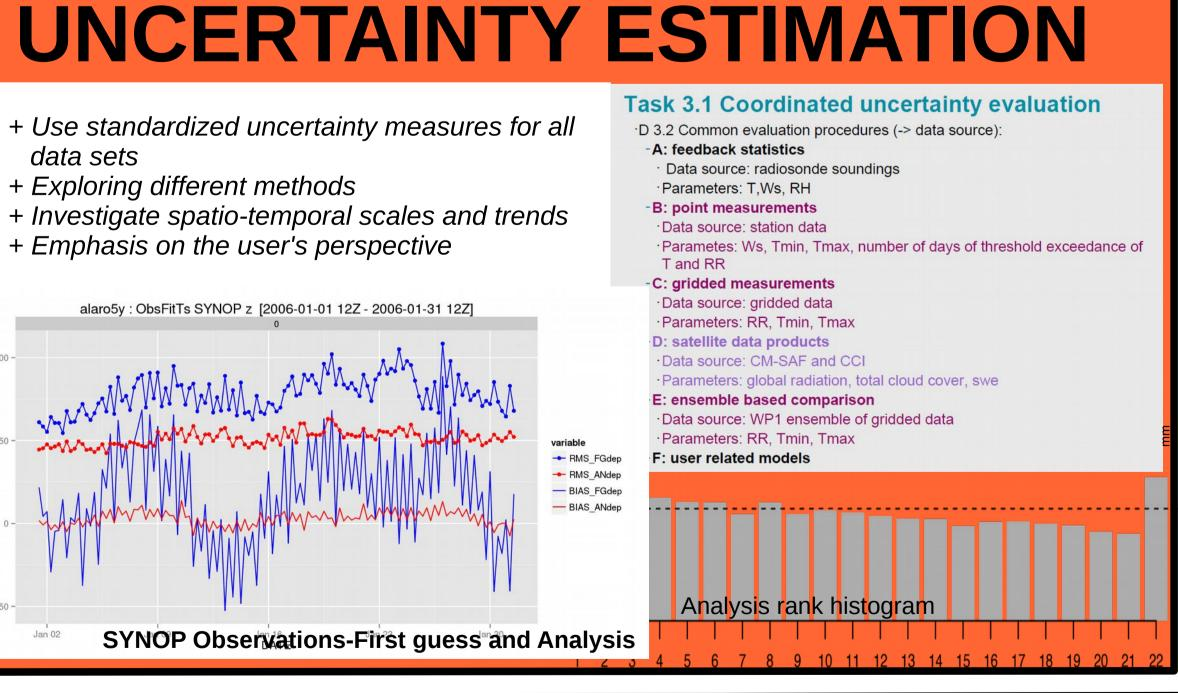
EURO4M

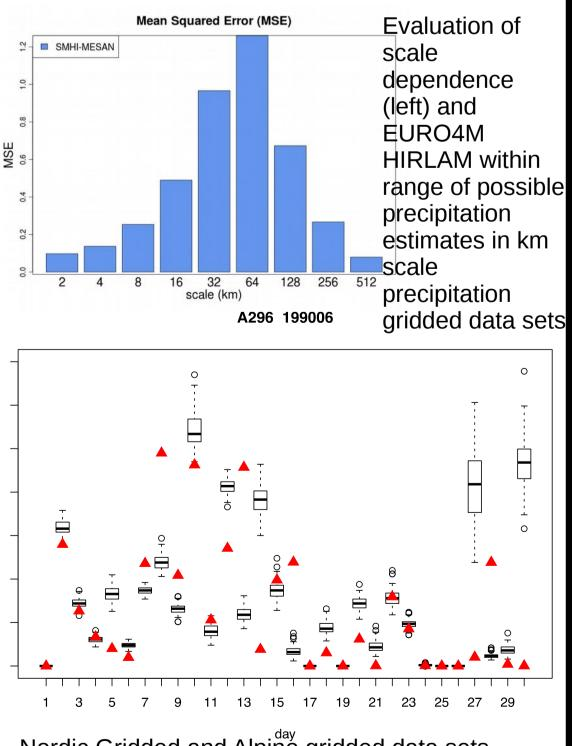
URA

USERS + Climate information + Bulletins for public + Information for policy makers + User interaction and evaluation + Downscaling

- + Model validation, climate
- + Energy wind and solar
- + Information and training
- + Agriculture and forestry season + Severe weather statistics







ECMWF

Services

MARS

MARS catalogue

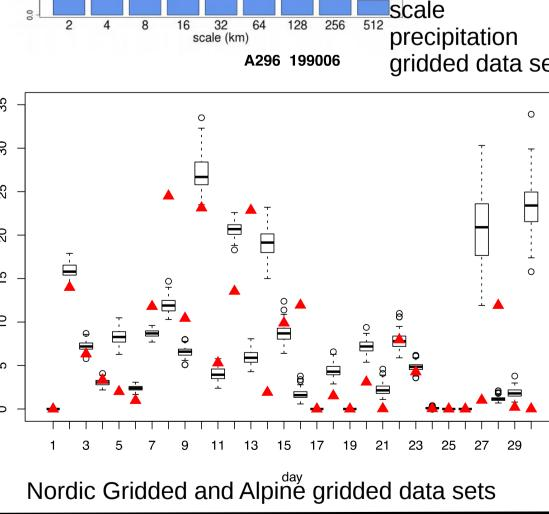
Access ECMW

public datasets


Public

datasets

Access MARS



Project partners







5 precursor FP7 projects

and attribution

Among 5 pre-operational Copernicus Projects (SPACE 9.1 call)

METEO FRANCE ALADIN – ALARO - > MESCAN

N=2 Analysis @ 11km

=> N=4, 6-h Forecast@5.5km

(used as Background)

MESCAN

SWd, LWd, Wind, Ps,

T2m, HU2m, RR24

5+ ? analysis Members @ 5.5km

Dynamical Downscaling with ALADIN

model (2 surface schemes ISBA/SURFEX)

Ens HARMONIE @ 11km

N=2, 6-h forecast @ 11km

Static Downscaling

N=2, 6-h Forecast @ 5.5km

(used as Background)

MESCAN *

ERA-CLIM2 European Reanalysis of the Global Climate System Uncertainties in Ensembles of Regional ReAnalyses **UERRA** QA4ECV Quality Assurance for Essential Climate Variables CLIPC A Climate Information Portal for Copernicus EUCLEIA European Climate and weather events: interpretation



URA



ERA-INTERIM





UERRA: Grant Agreement 607193 EU FP7 SPACE 2013-1