Miklós Balogh Gergely Bölöni Edit Hágel András Horányi Sándor Kertész László Kullmann Gábor Radnóti Roger Randriamampianina Gabriella Szépszó Helga Tóth

The operational ALADIN/HU model configuration

Sándor Kertész and András Horányi (kertesz.s@met.hu, horanyi.a@met.hu)

Operational configuration

- Model version: AL28
- Initial conditions: 3DVAR

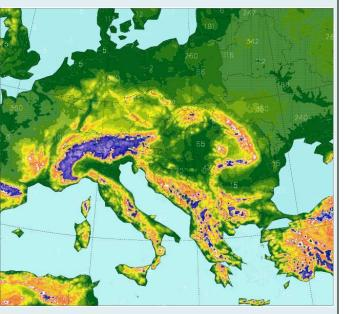
(operational since 17 May, 2005)

- Digital filter initialisation
- Boundary conditions from ARPEGE
- LBC coupling at every 3 hours
- Lambert projection
- 8 km horizontal resolution (349*309 points)
- 49 vertical model levels
- Linear spectral truncation
- 300 s time-step (two-time level SISL advection scheme)
- 48-hour integration twice a day
- · Hourly post-processing in the first 36 hours and 3 hourly afterwards

Operational suite

- Transfer ARPEGE LBC files from Météo France, Toulouse via Internet and satellite dissemination system (RETIM) as backup
- Lancelot (ee927) on 4 processors
- 3DVAR (+ data pre-processing and screening) on 26 processor
- Model integration on 24 processors
- Post-processing:
 - Input for visualization netCDF files with latitude/longitude grid
 - Dynamical adaptation of PBL wind to 5 km resolution (DADA)
 - Pseudo-temps (for aviation meteorology)
 - Pseudo-satellite movie
 - Input for environmental applications
 - Model Output Statistics (under development)
 - Verification (objective and subjective)
 - Archiving

Continuous monitoring supported by a web based system



The ALADIN/HU domain

Data assimilation

- 6 hourly analysis:
- ARPEGE analysis for the surface
- 3DVAR for the upper air fields
- B-matrix: standard NMC
- Background: 6 hour ALADIN forecast
- 3 hour LBC coupling frequency. The LBCs:
 - at 0 and 6 hour: long cut-off ARPEGE analysis
 - at 3 hour: 3 hour ARPEGE forecast
- DFI applied (in cycling and production)

Observation usage

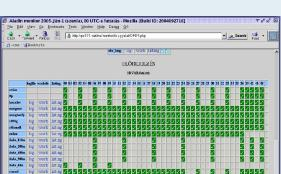
- Synop (surface pressure)
- Temp (T, u, v, q on standard pressure levels)
- ATOVS/AMSU-A (radiances from NOAA 15 and 16) with 80 km thinning distance
- AMDAR (T, u, v) with 25 km thinning distance and 1 hour time-window,
- a special pre-filter that allows only one profile in one thinning-box is also applied
- Experiments with:
 - GEOWIND (SATOB) from MSG
 - Windprofiler
 - ATOVS/ AMSU-B

· A web based system to monitor observation handling is under development

The computer system

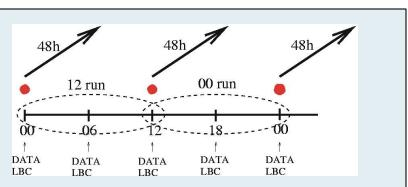
- IBM p690 server (regatta) + IBM (p655) cluster server
- CPU: 2* 32 processors (1,3 Ghz + 1,7 Ghz)
- Peak performance: 5.2 + 10 Gflops/processor
- 64+ 128 Gbyte internal memory
- 1 Tbyte disk space
- Loadleveler job scheduler
- Totalview debugger (on Regatta)





The web based monitoring system





The 3DVAR data assimilation cycle run at HMS





The 3DVAR observation monitor system

Two IBM supercomuters at HMS: p690 (left) and p655 (right)



